PHILIPPINES National Report and Presentation at the RSTC4

PART 1: Progress and status of project implementation (refers to Annex 1)

Indicators	Name/Location/Province	Target Species	Status		Estimated	Marine Habitat linkage		Refugia
			Adopted	In process (expected date)	Refugia Size (Hectares)	Type (coral, seagrass, mangrove)	Estimated Size (ha)	Profile (done/not yet)
Fisheries Refugia Adoption	Site 1: Bolinao, Pangasinan	Siganids	✓			Seagrass		✓
	Site 2: Coron, Palawan	Caesio cunning, Decapterus maruadsi		✓		Mangrov es		✓
	Site 3: Masinloc, Zambales	Auxis thazard, Pterocaesio teselleta, Sardinella fimbriata	√			Coral Reef and Seagrass		√
	If not yet achievement, give	a reason and strate	gic workplan	including expe	ected date for comp	letion.:		

Willingness of fisheries and environment sectors to agree on Establishment of Fisheries Refugia:

The Local Government Units including the Coastal Communities and other stakeholders have agreed and understood the importance of establishing Fisheries *Refugia* in 3 sites. Their willingness could be reflected in the results of a number of committee meetings, on-site stakeholder consultations and information-drive organized during 2017-2021.

Indicators	Site	List of the key community/stakeholder	Issues/problems in the establishment	How to achieve?
community / stakeholder engagement in establishing of Fisheries Refugia and implementation of agreed management measures	Refugia 1	 Local Government Unit Bureau of Fisheries and Aquatic Resources – Region I Department of Environment and Natural Resources PNP Maritime Philippine Coast Guard Bolinao School of Fisheries MPA Network People's Organization 		
	 Refugia 2 	 Local Government Unit Provincial Fisheries Office— Region III Department of Environment and Natural Resources PNP Maritime Philippine Coast Guard Coron School of Fisheries MPA Network People's Organization 	The LGU is requesting for a LoA between NFRDI and the site in order to have a more effective collaboration in the establishment of fisheries refugia in the area.	The NFRDI prepared a LoA for the site and the LGU is currently reviewing the LoA prior to agreement.
	 Refugia 3 	 Local Government Unit Bureau of Fisheries and Aquatic Resources – Region IV Department of Environment and Natural Resources PNP Maritime Philippine Coast Guard Academe - PRMSU MPA Network People's Organization 	One of the problems in this site is the difficulty in arranging activities due to community lockdowns.	The Team will conduct activities within the timeline as soon as the pandemic protocol hasten.

Indicators	Progress and status	Remarks
Reform of national policy, legal		All activities will be
and regulatory frameworks		conducted and
governing the management of		completed by the
fisheries refugia		end of 2021.

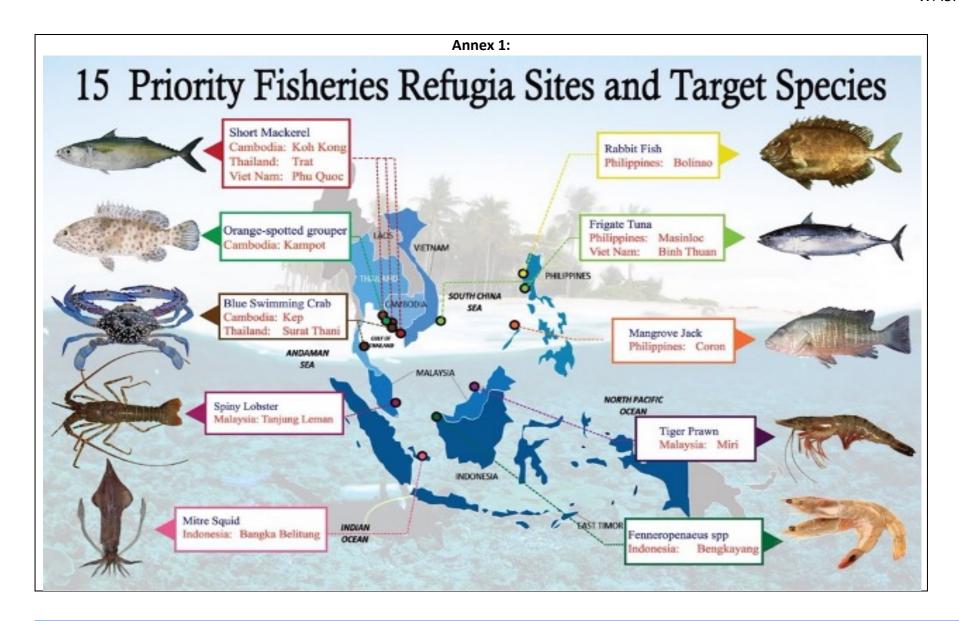
Indicators	Sharing country experience on changing of fisherfolk attitude	Remarks
Status of enabling	For project implementation, Philippines followed the Fisheries <i>Refugia</i> Management Framework including the	
environment reform	conduct and coordination of the National Fisheries Refugia, Scientific and Technical Committee Meetings, Site-	
including extent of	board committee meetings, and workshops and consultation for the LGU and the stakeholders. A positive	
g entent of	feedback from the LGU especially from the fishing community with the introduction of the fisheries refugia in the	

behavioural change among small-scale fisherfolk at refugia sites	3 sites. Through the information-drive and community consultations, the suggestions and questions from the coastal communities were addressed and answered. The fisherfolk have strong disagreements with the establishment of MPAs in their municipalities, however, through the workshops they have understood the difference and the boon of establishing fisheries refugia for a more productive fishing stock. With proper guidance and continued technical support, the fisherfolk began to understand the importance of protecting the 2 major life	
	stages of fishes which could greatly improve the fishing stock of the community in the future.	

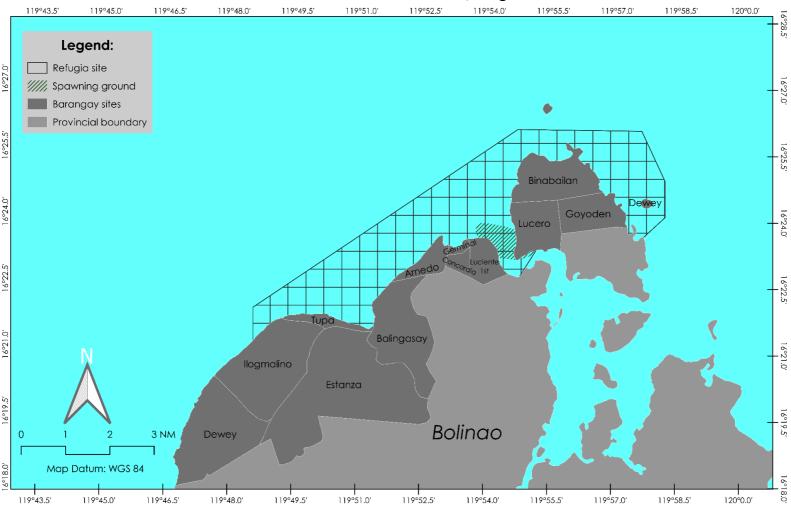
WP.5.4

PART 2: Statistical Data

Indicators	Type of Boat	17	18	19	20
Number of fishing boat at refugia sites from 2017 - 2020	Bottom set gillnet			159	
Site 1: Bolinao	Handline			40	
	Multiple handline			39	
	Spear gun			35	
	Drift long line			17	
	Surface set gillnet			9	
	Fish lift net (Basing)/Bagnet			5	
	Octopus/Squid luring device/			4	
	Crab lift net (Bintol)/pot			2	
	Squid pot			2	
	SUBTOTAL			312	
Number of fishing boat at refugia sites from	Bagnet				2
2017 - 2020 Site 2: Communication	Gillnet				1
Site 2: Coron	Handline				29
	Spear Gun				2
	SUBTOTAL				34
Number of fishing boat at refugia sites from	Bagnet				1
2017 - 2020 Site 3: Magaintag	Gillnet				38
Site 2: Masinloc	Hook and Line				77
	Multiple Handline				2
	Scoop Net				5
	Spear Gun				4
	SUBTOTAL				127

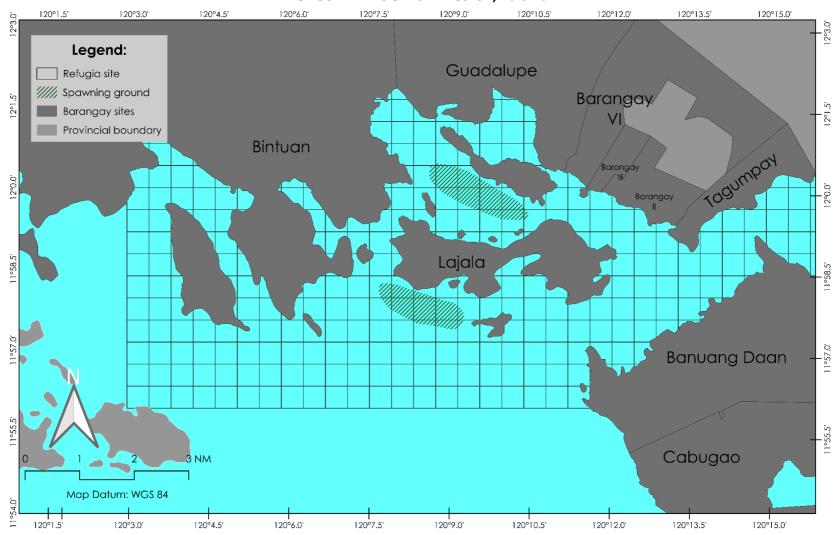


PROPOSED REFUGIA SITE: Bolinao, Pangasinan



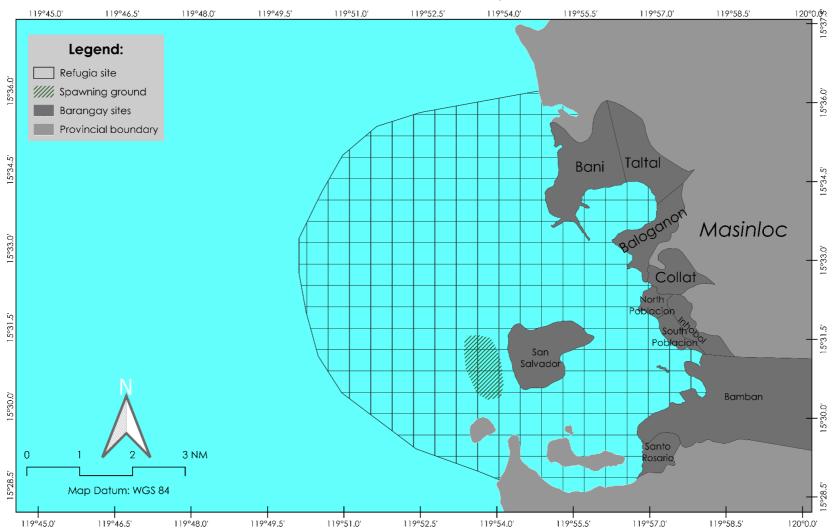
Establishment and Operation of a Regional System of Fisheries Refugia in the South China Sea and Gulf of Thailand

PROPOSED REFUGIA SITE: Coron, Palawan



Establishment and Operation of a Regional System of Fisheries Refugia in the South China Sea and Gulf of Thailand

PROPOSED REFUGIA SITE: Masinloc, Zambales



Establishment and Operation of a Regional System of Fisheries Refugia in the South China Sea and Gulf of Thailand