







CAMBODIANATIONAL REPORT AS OF 30 June 2022

MR. LENG SYVANN NATIONAL SCIENTIFIC AND TECHNICAL FOCAL POINT SEAFDEC/UNEP/GEF/FISHERIES REFUGIA PROJECT

6th REGIONAL SCIENTIFIC AND TECHNICAL COMMITTEE

MEETING

4-6 July 2022

SEAFDEC/Training Department, Samutprakarn, Thailand







Content of Presentation

- 1. Fisheries Refugia Project Site
- 2. Establishment and Management Measurement of Fisheries Refugia
- 3. Fisheries Refugia Management and Coordination Structure
- 4. Legal Framework and Strategy plan for Fisheries Refugia Management







1. Fisheries Refugia Project Site











2. ESTABLISHMENT AND MANAGEMENT OF FISHERIES REFUGIA

2.1 BACKGROUND OF FISHERIES REFUGIA IN KEP PROVINCE







➤ Site Name: Marine Fisheries Management Area including Fisheries Refugia at Koh Po, Kep province

➤ Target Species: Blue Swimming Crab and Anchovy

> Total size: 11307ha

➤ Endorsed Date: 12 April 2018

- SITE BASED MANAGEMENT BOARD FOR THE MARINE FISHERIES MAANAGEMENT AREA INCLUDING BSC REFUGIA
 - Provincial Management committee (chaired by provincial governor and with various government agencies participations)
 - Provincial Technical Working Group (chaired by provincial deputy governor and with various government agencies, NGOs, private sectors and communities participation









MANAGEMENT MEASURE OF MARINE FISHERIES MANAGEMENT AREA INCLUDING BSC REFUGIA IN KEP PROVINCE



Closed season of BSC starting from May to July, all kinds of fishing gears targeted catching crabs and negatively impact are prohibited

No closing season for Anchovy but only small scale fishing gears are allowed.

Deploying 345 concrete blocks into MFMA and refugia site in order to protect marine habitat and improve marine habitat and prevent illegal fishing activities

Disseminate a noticed letter duirng closed season of BSC starting from May to July through local media, facebook of provincial hall administration, and meeting with fishermen





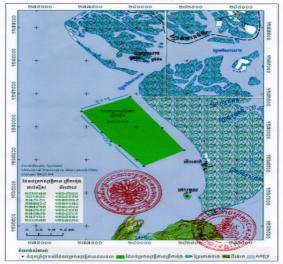








2.2 BACKGROUND OF FISHERIES REFUGIA IN KOH KONG PROVINCE





Site Name: Mackerel Fisheries Refugia at Peam Krasob, Koh Kong Province

> Target Species: Short Mackerel

➤ Refugia Site Size: 1283ha

➤ Endorsed Date: 16 September 2019

> SITE BASED MANAGEMENT BOARD FOR THE MARINE FISHERIES MAANAGEMENT AREA INCLUDING BSC **REFUGIA**

- Provincial Management committee (chaired by provincial governor and with various government agencies participations)
- Provincial Technical Working Group (chaired by provincial deputy governor and with various government agencies, NGOs, private sectors and communities participation







MANAGEMENT MEASURE OF SHORT MAKEREL REFUGIA IN KOH KONG PROVINCE



- Closed season of short mackerel starting from December to March and during that time, all kinds of fishing gears targeted short mackerel and negatively impact to mackerel are prohibited
- Patrolling, crack down illegal fishing, and stand by at the refugia site,
- Deploying 50 concrete blocks into fisheries refugia site in order to prevent illegal fishing at refugia site and to improve artificial habitats
- Disseminating a noticed letter on closed season of short mackerel starting from December to March



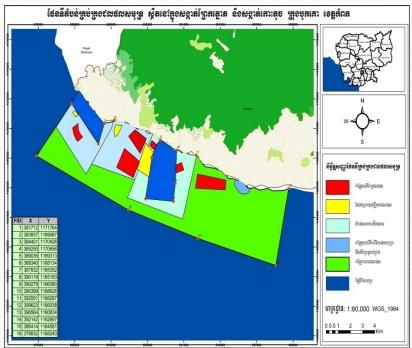








2.3 BACKGROUND OF FISHERIES REFUGIA IN KMAPOT PROVINCE





- ➤ Site Name: Marine Fisheries

 Management Area including Grouper

 Fisheries Refugia at Preak Thnoat, Kampot

 Province
- > Target Species: Grouper
- ➤ Estimated MFMA and Refugia Site Size: 8904ha including 284ha for juvenile grouper fisheries refugia area
- ➤ Endorsed Date: Not approved yet, on final discussion at provincial level especially outer boundary and zoning








MANAGEMENT MEASURE OF MARINE FISHERIES MANAGEMENT AREA INCLUDING JUVENILE GROUPER REFUGIA IN KAMPOT PROVINCE



❖ Deploying 50 concrete blocks into fisheries refugia site in order to prevent trawler from fishing at refugia site and to serve as the artificial habitats for some key fish species and endangered species as well,



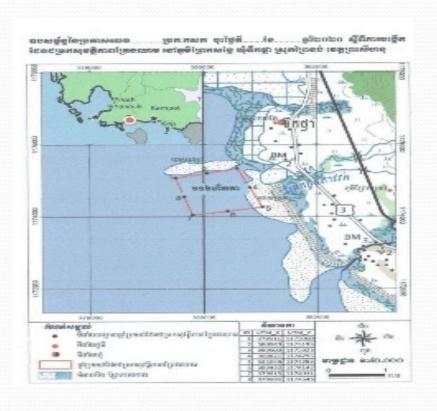
- Prohibit trawlers and gear with small mesh size within MFMA and refugia site,
- Even though the refugia site has not been endorsed but some activities have been carried out including patrolling and dissemination.







2.4 BACKGROUND OF FISHERIES REFUGIA IN PREAH SIHANOUK PROVINCE



- ➤ Site Name: Blood Cockle Fisheries Refugia at Prek Sangke village, Tek Khlar commune, Prey Nob district, Preah Sihanouk province
- ➤ Target Species: Blood cockle (*Anadam granosa*)
- ➤ Refugia Site Size: 116ha
- ➤ Adorsed Date: 20 August 2020
- SITE BASED MANAGEMENT BOARD will be established
- Management plan will be formulated









MANAGEMENT MEASURE OF BLOOD COCKLE REFUGIA IN PREAH SIHANOUK PROVINCE



- Closed season of blood cockle fishing starting from June to October
- All kind of fishing gears targeted blood cockle are prohibited during closing season
- Only hand collection is allowed during open season
- Allow to collect blood cockle by hand during open season
- So far, 50 concrete blocks were deployed
- Demarcate the boundary of blood cockle refugia site





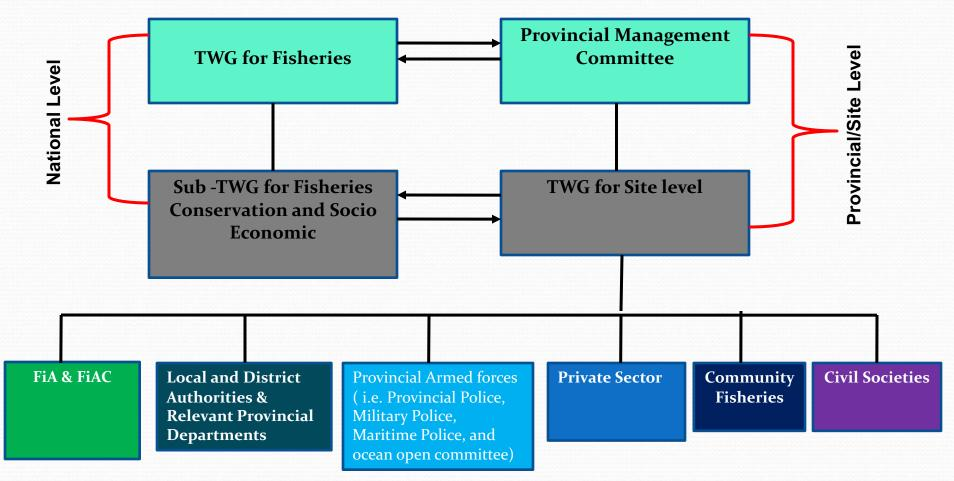








3. MANAGEMENT AND COORDINATION STRUCTURE



- At national level it, Technical Working Group (TWG) for Fisheries is chaired by Director General of FiA. Fisheries Refugia in sub-group of socio economic and conversation chaired by DDG of FiA.
- At provincial level, Provincial Management Committee (PMC) is chaired by Provincial Governor. Technical Working Group for Site chaired by Provincial Deputy Governor.







4. Legal Framework and Strategy plan for Fisheries Refugia Management







Establishment and Operation of a Regional System of Fisheries Refugia in the South China Sea and Gulf of Thailand

FISHERIES REFUGIA PROFILE
AND LANDING SITE IN KEP PROVINCE



Prepared by
DEPARTMENT OF FISHERIES CONSERVATION
FISHERIES ADMINISTRATION
CAMBODIA

- ➤ Three proclamations on the establishment of the management area of fisheries refugia in kep, Koh Kong, and Preh Sihanouk provinces have been adopted
- Three fisheries refugia profiles in Kep, Kampot, and Koh Kong province have been adopted









Establishment and Operation of a Regional System of Fisheries Refugia in the South China Sea and Gulf of Thailand

FISHERIES REFUGIA PROFILE
AND LANDING SITE IN KOH KONG PROVINCE



Prepared by
DEPARTMENT OF FISHERIES CONSERVATION
FISHERIES ADMINISTRATION
CAMBODIA










Establishment and Operation of a Regional System of Fisheries *Refugia*in the South China Sea and Gulf of Thailand

FISHERIES REFUGIA PROFILE
AND LANDING SITE IN KAMPOT PROVINCE



Prepared by

DEPARTMENT OF FISHERIES CONSERVATION

FISHERIES ADMINISTRATION







Kingdom of Cambodia Nation Religion King





5-YEAR ACTION PLAN FOR MARINE FISHERIES MANAGEMENT AREA IN KOH PO AND KOH TONSAY ARCHIPELAGO, KEP PROVINCE (2020-2024)







December, 2019

- ➤ 5 year-Action Plan for Marine Fisheries Management Area including BSC refugia at Koh Po and Koh Tonsay Archipelago, Kep province has been officially approved and implemented
- ➤ National guideline for fisheries refugia management is a final draft, but it is needed to review it again before publishing
- National Action Plan for Fisheries Refugia Management is needed to consult and discuss more with relevant stakeholders at provincial and national level to finalize this document

4. Continue







The concept of fisheries *refugia* has been integrated into:

- ➤ National Plan of Action for Combating IUU Fishing
- > Final draft of 10 year strategy plan for fisheries conservation,
- Marine Management Plan
- > Included in the draft New Law on Fisheries Law as follows:
 - ❖ Article 15 and 16: Stated about type of Fisheries Management with inclusion of Fisheries Refugia (FR)
 - ❖ Article 17: Stated about Legal type to support the establishment of FR
 - ❖ Article 20: Stated about Where FR shall be established
 - ❖ Article 24: Stated about Restriction of fishing activities within FR
 - Article 126: Stated about Penalty (250\$ 2500\$) and in some case the amount is double.







Continue





Leaflets on fisheries refugia has been published and distributed to participants during National Fish Day Ceremony on 1st July 2022.



ដែល៩)ម្ភុគសុខត្តិភាព៩លផលសម្បុធ



UN® &

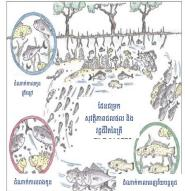


ទម្រង់នៃកន្លែងគ្រប់គ្រងថ្មីមួយដែលមានឈ្មោះថា **ខែឧស្សមកសុខត្តិភាពសលផលសមុទ្រ** ត្រូវបានទទួលស្គាល់ និងប្រើប្រាស់ ដើម្បីគ្រប់គ្រងធនធានជលផលសមុទ្រនៃបណ្ដា ប្រទេសក្នុងតំបន់សមុទ្រចិនភាគខាងត្បូង និងឈូងសមុទ្រថៃ។

*និយមន័យនៃដែល៩)មុកសុខគ្គិភាព៩លផលសមុទ្រ

ជាភូមិសាស្ត្រមួយត្រូវបានកំណត់នៅក្នុងដែននេសាទ សមុទ្រ ដើម្បីការពារប្រភេទធនធានជលផលជាគោលដៅ ក្នុង ដំណាក់កាលនៃវដ្ឋជីវិតណាមួយ សម្រាប់ធានាបានការប្រើប្រាស់ ប្រកបដោយនិវន្តរភាព។ នៅក្នុងដំណាក់កាលពិសេសនេះ ការធ្វើ នេសាទលើប្រភេទដែលកំពុងត្រូវបានការពារនោះ ត្រូវបានហាម ឃាត់ ប៉ុន្តែសកម្មភាពនេសាទលើប្រភេទផ្សេងៗទៀតក្នុងទីតាំង នោះ ត្រូវបានអនុញ្ញាតជាជម្ងួតា ប្រសិនបើសកម្មភាពទាំងនេះ មិនរំខាន ឬប៉ះពាល់ជាអវិជ្ជមានដល់ប្រភេទដែលកំពុងតែត្រូវបាន ការពារ។ ក្រោយរយៈពេលនៃការពារក្នុងដំណាក់កាលពិសេស នោះ ការនេសាទ នៃប្រភេទដែលជាគោលដៅ និងប្រភេទដទៃ ទៀតត្រូវបានអនុញាតជាធម្មតា ដោយស្របទៅតាមលិខិត បទដានច្បាប់ជាធរមាន។

ជាទូទៅ ដែនជម្រកសុវត្ថិភាពជលផល ធូរត្រូវបានប្រើ ប្រាស់សម្រាប់ការពារប្រភេទធនធានជលផលដែលជាគោលដៅ ក្នុងដំណាក់កាលបន្តពូជ ឬដំណាក់ពងកូន ពីព្រោះថា បើយើង ប្រភេទធនធានជលផលដែលកំពុងរងគ្រោះថ្នាក់ ជាពិសេសពពួក ជ្រកទឹក សេះសមុទ្រ ផ្សោត អណ្ដើកសមុទ្រ ។ល។



*កាមខ្លើតដែល៩)មកសុខត្តិភាពភូល្យមុខេសកម្ពុជា

សព្វថ្ងៃនេះ ប្រទេសកម្ពុជា បានបង្កើតដែនជម្រកសវត្ថិ ភាពជលផលបានបីកន្លែង ដែលត្រូវទទួលស្គាល់តាមផ្លូវច្បាប់និង រដ្ឋបាលខេត្ត រួមមានសេចក្តីប្រកាសស្តីពីការបង្កើតដែនជម្រក សុវត្ថិភាពក្នាមសេះនៅកោះប៉ូ ខេត្តកែប ដែលមានទំហំ៤១៧ហត ចុះនៅថ្ងៃទី១២ ខែមេសា ឆ្នាំ២០១៨ សេចក្តីប្រកាសស្ដីពីការ បង្កើតដែនជម្រកសុវត្ថិភាពត្រីកាម៉ុង នៅ៣មក្រសោប ខេត្ត កោះកុង ដែលមានទំហំ១២៨៣ហត ចុះនៅថ្ងៃទី១៦ ខែកញ្ញា ឆ្នាំ ២០១៩ និងសេចក្តីប្រកាសស្តីពីការបង្កើតដែនជម្រកសុវត្ថិភាព ក្រែងឈាម នៅព្រៃនប់ ខេត្តព្រះសីន ចុះនៅថ្ងៃទី២០ ខែសីហា ឆ្នាំ២០២០ ដែលមានទំហំ១១៦ហត។ ដែនជម្រកសុវត្ថិភាពទាំង អស់នេះ កំពុងត្រូវបានអនុវត្តន៍និងគ្រប់គ្រងយ៉ាងមានប្រសិទ្ធិភាព ពីសំណាក់ខណះដកាលដល់ផលសហភារជាអមសេហគម

០១ ខែធ្នូ ដល់ ថ្ងៃទី៣១ ខែមិនា និងក្លាមសេះចាប់ពីថ្ងៃទី០១ ខែ ឧសភា ដល់ ថ្ងៃទី៣១ ខែកក្កដា ព្រមទាំងចុះត្រតពិនិត្យ ល្បាត និងបង្គ្រាបបទល្មើសនេសាទ ដែលអាចកើតមានឡើងក្នុងទីតាំង ដែនជម្រកសុវត្ថិភាពជលផល។ ដោយឡែក ប្រភេទក្រែងឈាម ត្រូវបានហាមឃាត់ការនេសាទក្នុងដែនជម្រកសុវត្ថិភាពជលផល នៅភូមិសង្កែ ឃុំទឹកថ្លា ស្រកព្រៃនប់ ខេត្តព្រះសីហនុ ចាប់ពីថ្ងៃទី



***គាមេញ្ជាល**នម្រច់នៃខែ៩២ន្រគសុខគ្គិតាព៩លផល សត់នៃដ្_ំចដែតទូស៊ីនេះ នុច្ចខ្មុន្នខម្មនេះ គេនៃសាស្ត្រ

ដែនជម្រកសវតិភាពជលផលបានកាយជាឧបករណ៍នៃ ការគ្រប់គ្រងនិងអភិរក្សធនធានជលផលសមុទ្រ ដែលត្រូវបាន ទទួលស្គាល់ដោយថ្នាក់ជាតិ ថ្នាក់ក្រោមជាតិ និងសហគមន៍មូល ដ្ឋាន។ ដោយយល់ឃើញពីសារៈប្រយោជន៍នេះ គោលគំនិតនៃ ដែនជម្រកសុវត្ថិភាពជលផល ត្រូវបានដាក់បញ្ចូល ទៅក្នុងសេចក្តី ព្រាងច្បាប់ជលផលថ្មី ផែនការយុទ្ធសាស្ត្រ១០ឆ្នាំ (២០១៩-២០២៩) សម្រាប់អភិរក្សជលផល និងផែនការគ្រប់គ្រងនៃធនធានជលផល សមុទ្រ។ ការបញ្ចូលទៅក្នុងក្របខណ្ឌច្បាប់នេះ គឺមានគោលដៅក្នុង ការអនុវត្តច្បាប់ឱ្យបានពេញលេញ ដើម្បីធានដល់ការគ្រប់គ្រង ដែនជម្រកសុវត្ថិភាពឱ្យកាន់តែមានប្រសិទ្ធិភាពថែមទៀត។









Thank you very much for your attention

